SUBDIVISION REGULATIONS

Summary: This article establishes procedures for the subdivision of land. Included are requirements for the division of land into a subdivision, as defined in Appendix A of this Ordinance, as authorized by NCGS § 160A-371 to 160A-376.

Table of Contents

SECTION		PAGE
1.1	GENERAL STANDARDS	1-2
1.2	CRITERIA FOR SUBDIVISION APPROVAL	1-6
1.3	MINOR SUBDIVISIONS	1-7
1.4	MAJOR SUBDIVISIONS	1-11
1.5	OPEN SPACE REQUIREMENTS	1-22
1.6	LOT DESIGN STANDARDS	1-28

1.1 GENERAL STANDARDS.

A. PURPOSE.

- 1. This Article shall officially be known, cited and referred to as the Subdivision Regulations of the Town of Badin, North Carolina.
- 2. As required by NCGS §§ 160A-371 to 160A-376, the purpose of establishing this Article is:
- a. To ensure the orderly growth and development of the Town, including the requirement that adequate public facilities are available to serve new subdivisions of land, and the use of techniques such as the timing and sequencing of development, promotion of infill development in existing neighborhoods and non-residential areas with adequate public facilities, the assurance of urban form and open space separation of urban areas, the protection of environmentally critical areas and areas premature for urban development.
- b. To provide for the coordination of streets and highways within proposed subdivisions with existing or planned streets and highways and with other public facilities.
- c. To provide for the dedication or reservation of recreation areas serving residents of the immediate neighborhood within the subdivision or for provision of funds to be used to acquire recreation areas serving residents of the development or subdivision or more than one subdivision or development within the immediate area.
- d. To provide rights-of-way or easements for street and utility purposes including the dedication of rights-of-way pursuant to NCGS §§136-66.10 or 136-66.11.
- e. To provide for the distribution of population and traffic in a manner that will avoid congestion and overcrowding and will create conditions essential to public health, safety, and the general welfare.
- f. To provide that the final plat show sufficient data to determine readily and reproduce accurately on the ground the location, bearing, and length of every street and alley line, lot line, easement boundary line, and other

property boundaries, including the radius and other data for curved property lines, to an appropriate accuracy and in conformance with good surveying practice.

B. APPLICABILITY

- 1. This Article shall apply to any subdivision, as defined in Appendix A of this Ordinance, within the corporate limits of the Town or any extraterritorial jurisdiction established pursuant to NCGS § 160A-360.
- 2. Land that has been subdivided prior to the effective date of these regulations should, whenever possible, be brought within the scope of these regulations to further the purposes of this Ordinance. However, all existing preliminary plats that were approved under the prior Ordinance shall remain valid unless or until the approval expires.
- 3. **Rural Subdivisions.** Any tract of land to be subdivided for the purpose of residential development within an RA zone shall comply with the provisions of this and the the Subdivision Ordinance.

C. AUTHORITY AND JURISDICTION

- 1. The Planning and Zoning Board is vested with the authority to review and make recommendations to the Town Council on preliminary plats. The Town Council is vested with the authority to review, approve, conditionally approve and disapprove applications for preliminary plats.
- 2. The Administrator is vested with the authority to review and approve sketch plats and to approve, conditionally approve and disapprove applications for conveyance plats (minor subdivisions).
- 3. The Director of Public Works or their designee is vested with the authority to review and approve Construction Plans, Subdivision Improvement Agreements, and Maintenance Bonds. The Director of Public Works or their

designee is also granted the authority to inspect and accept or deny all improvements as required by this Section.

4. The Town Council is vested with the authority to accept all public dedications including, but not limited to right-of-way, easements, park facilities, and open space.

D. WHEN A SUBDIVISION PLAT IS REQUIRED.

- 1. From and after the effective date of this chapter, the owner or proprietor of any tract of land who desires to Subdivide land (to create a "Subdivision") shall be required to submit a plat of such Subdivision to the Administrator, whom is hereby charged with the responsibility for coordinating the processing of such plats. The subdivision plat submitted to the Administrator must be made in accordance with the regulations set forth in this Article.
- 2. No person shall Subdivide Land without making and recording a plat and complying fully with the provisions of this Article and all other state and local laws and regulations applying to Subdivisions.
- 3. No person shall sell or transfer ownership of any lot or parcel of land by reference to a plat of a subdivision before such plat has been duly recorded with the Register of Deeds, unless such subdivision was created prior to the adoption of this Ordinance and any other subdivision ordinance applicable thereto.
- 4. No building permit or certificate of occupancy shall be issued for any parcel or plat of land which was created by subdivision after the effective date of this Ordinance, and no construction of any public or private improvements shall be commenced, except in conformity with the requirements of this Ordinance.
- 5. In any matter in which a court orders the partition of land by dividing the same among the owners, such action shall be exempt from the provisions of this Article, provided that the Town is made a party defendant to said action and gives its consent or fails to file responsive pleadings to said division of the property.

6. A final subdivision plat shall be approved by the Administrator before the subdivision of a parcel may be recorded. No land may be subdivided through the use of any legal description other than with reference to a plat approved by the Administrator in accordance with these regulations.

E. WHEN A SUBDIVISION PLAT IS NOT REQUIRED.

- 1. Pursuant to NCGS § 160A-376, a subdivision plat shall not be required for any of the following: (see definition of "Subdivision" in Appendix A).
- 2. The combination or recombination of portions of previously subdivided and recorded lots where the total number of lots is not increased and the resultant lots are equal to or exceed the standards of the Town as shown in this Ordinance;
- 3. The division of land into parcels greater than 10 acres where no street right-of-way dedication is involved.
- 4. The public acquisition by purchase of strips of land for the widening or opening of streets.
- 5. The division of a tract in single ownership whose entire area is no greater than two acres into not more than three lots, where no street right-of-way dedication is involved and where the resultant lots are equal to or exceed the standards of the municipality, as shown in this Ordinance.

F. RECORDATION OF UNAPPROVED PLAT PROHIBITED.

The Register of Deeds shall not file or record any subdivision plat required by this Ordinance until such plat shall have been approved, and such approval evidenced thereon, in accordance with the regulations set forth in this Article.

G. SALE OF PROPERTY IN VIOLATION OF THIS ORDINANCE PROHIBITED.

No land described in this Section shall be subdivided or sold, or transferred until each of the following conditions has occurred in accordance with these regulations:

- 1. the subdivider or his agent has submitted a conforming sketch plat of the subdivision to the Administrator; and the subdivider or his agent has obtained approval of the sketch plat, a preliminary plat (when required), and a final plat as provided in this Section; and
- 2. the subdivider or his agent files the final or conveyance plat with the Register of Deeds.

H. CLASSIFICATION OF APPLICATIONS.

Before any land is subdivided, the owner of the property proposed to be subdivided, or his authorized agent, shall apply for and secure approval of the proposed subdivision in accordance with the following procedures, which include two (2) principal steps for an expedited or minor subdivision and three (3) principal steps for a major subdivision:

- 1. Minor Subdivision ($\S 1.3$).
- a. Sketch Plat
- b. Conveyance or Final Plat
- 2. Major Subdivision (§ 1.4).
- a. Sketch Plat
- b. Preliminary Plat
- c. Final Subdivision Plat

Table 1.1 Classification of Subdivisions

(A)	(A)		(C)
CLASSIFICATION	STAGE	DESIGNATED AGENCY (DECISION- MAKER)	TIME LIMIT FOR PROCESSING
Minor Subdivision	Sketch Plat	Administrator	15 working days
Minor Subdivision	Conveyance Plat or Final Plat	Town Council w/ Administrator recommendation	25 working days
Major Subdivision	Sketch Plat	Planning Board w/ Administrator recommendation	25 working days
Major Subdivision	Preliminary Plat	Town Council, after receiving a recommendation from the Planning & Zoning Board	60-90 days
Major Subdivision	Final Plat	Town Council	25 working days
Construction Plans	-	Director of Public Works or their designee, as delegated by this Ordinance	30 days
Exception from Subdivision Ordinance (see § 1.4.Q)	-	Town Council, after receiving a recommendation from the Planning & Zoning Board	Reasonable period of time, depending on circumstances and scope of application

1.2 CRITERIA FOR SUBDIVISION APPROVAL.

- It is the intent of this Ordinance that A. land to be subdivided shall be of a character that it can be used safely for building purposes without danger to health or peril from fire, flood, or other menace, and land shall not be subdivided until adequate public facilities and improvements are existing or proposed, and proper provision has been made for drainage, water, sewerage, and capital improvements such as schools, parks, recreational facilities, transportation facilities and improvements. Accordingly, the Administrator or Town Council shall not approve a subdivision plat unless all of the following findings with respect to the proposed development are made:
- 1. The proposed land uses are in accord with the adopted *Comprehensive Plan* and the Official Zoning Map, or that the means for reconciling any differences have been addressed. A Preliminary Plat may be processed concurrently with a rezoning request.
- 2. The proposed subdivision conforms to all relevant requirements of this ordinance and to any variances that have been granted to permit any nonconformance. The plat shall meet all requirements of this Ordinance with respect to lot size and area, and in no way create a violation of any applicable current ordinances, statutes or regulations.
- 3. The proposed development, including its lot sizes, density, access and circulation, are compatible with the existing and/or permissible future use of adjacent property.
- 4. That the proposed subdivision will not have detrimental impacts on the safety or viability of permitted uses on adjacent properties.
- B. That the soils and topography have been adequately studied to ensure that all lots are developable for their designated purposes.
- 1. That any land located within Zone A as shown on the currently adopted Flood Boundary and Floodway Maps of the Flood Insurance Study, is determined to be suitable for its intended use and that the proposed subdivision

- adequately mitigates the risks of flooding, inadequate drainage, soil and rock formations with severe limitations for development, severe erosion potential, or any other floodplain-related risks to the health, safety or welfare of the future residents of the proposed subdivision in a manner consistent with this ordinance, as described in the Floodplain Ordinance of the town of Badin.
- C. The proposed name of a subdivision shall be approved by the Stanly County E-911 Coordinator(s) and shall not use a word, or phrase, which is the same as, similar to, or pronounced the same as a word or phrase in the name of any other subdivision in Stanly County or any municipality or jurisdiction in the County. Proposed subdivisions may only use a duplicate subdivision name in the event that the Administrator requires the use of the same name for purposes of clear identification.
- D. In considering an application for a subdivision plat, the decision-making agency shall consider and may impose modifications or conditions to the extent that such modifications or conditions are necessary to ensure compliance with the criteria of this § 1.2.

1.3 MINOR SUBDIVISIONS.

A. MINOR SUBDIVISION DEFINED.

A minor subdivision is defined as a subdivision involving no new public street right-of-way dedications (except widening of existing, platted street rights-of-way).

B. UTILITY EXTENSIONS PERMITTED UNDER A MINOR PLAT.

A utility extension shall be defined as the extension of a water or sewer line that falls under the ownership and maintenance of the Town of Badin and shall require permitting by the State of North Carolina (or the Town if approved by the State for "Self-permitting"). Such extension shall require a right-of-way or easement. If applicable, utility extensions shall be allowed under a minor plat review provided that:

- all construction drawings for utility extensions are submitted and approved in accordance with § 1.4.K of this Ordinance;
- all lines/improvements are constructed in accordance § 1.4.Kof this Ordinance; and
- a final plat shall not be approved until all utility extension improvements have been inspected and accepted in accordance with §§ 1.4.K-1.4.P of this Ordinance.

C. GENERAL SUBMISSION REQUIREMENTS.

Applications for sketch plat and final 1. plat approval shall be submitted to the Administrator for completeness Appendix B outlines the information that is to be submitted with an application for any type of subdivision plat. The Administrator shall determine whether the application is complete and complies with the submission requirements set forth in Appendix B. If the application is incomplete or the submission requirements have not been complied with, the Administrator shall so notify the Applicant, specifying the deficiencies. Incomplete and/or non-compliant submissions shall not be processed.

D. SKETCH PLAT SUBMISSION REQUIREMENTS.

- 1. The applicant shall schedule an appointment and meet with the Administrator to discuss a sketch plan. The Administrator shall also advise the applicant, when appropriate, to discuss the proposed subdivision with those officials who must eventually approve those aspects of the subdivision plat coming within their jurisdiction.
- The Administrator, upon consultation 2. with the Director of Public Works or their designee, shall issue either the Notice to Proceed or a Notice of Noncompliance not later than fifteen (15) days after the date on which the sketch plat was submitted to the Administrator. The Administrator shall issue a Notice to Proceed only if the sketch plat complies with all applicable laws governing the subdivision of land. The approval shall include, as appropriate, recommended changes in the sketch plat to be incorporated into the final (conveyance) plat. Subsequent to an approval, the applicant may proceed directly to the filing of an application for approval of a final subdivision plat (conveyance plat) as provided in these regulations. If the sketch plat of a minor subdivision is denied by the Administrator, the applicant may appeal to Planning and Zoning Board. The Planning and Zoning Board shall review the application, and shall affirm or reverse the decision of the Administrator. The applicant shall have one (1) year from the date that the sketch plat is approved to submit a conveyance plat, after which time a new sketch plat must be submitted for approval.

E. FINAL PLAT SUBMISSION REQUIREMENTS.

- 1. In order to provide a simplified review procedure, submission of a Final Plat may be in the form of:
 - a. a standard plat in accordance with the provisions of Appendix B; or
 - b. a conveyance plat in accordance with the provisions of Appendix B, subject to the following limitations.

- 2. **Conveyance Plat.** If the Administrator finds that the sketch plat meets the requirements of a minor subdivision and that there are no adverse effects on the remainder of the parcel or on adjoining property, then the subdivider may proceed with the preparation of a conveyance plat. A subdivision shall be deemed to have no adverse affects on the remainder of the parcel or on adjoining property if:
 - a. The subdivision meets the definition of Minor Subdivision as set forth in § 1.3.A of this Ordinance); and
 - b. The subdivision contains no Critical Areas (see definitions) on any portion of the property to be subdivided or developed; and
 - c. The conveyance plat shall be recorded in the same manner, and shall be subject to the same restrictions, as a final plat (see § 1.3.F).
 - d. The conveyance plat shall comply in all respects with the sketch plan.

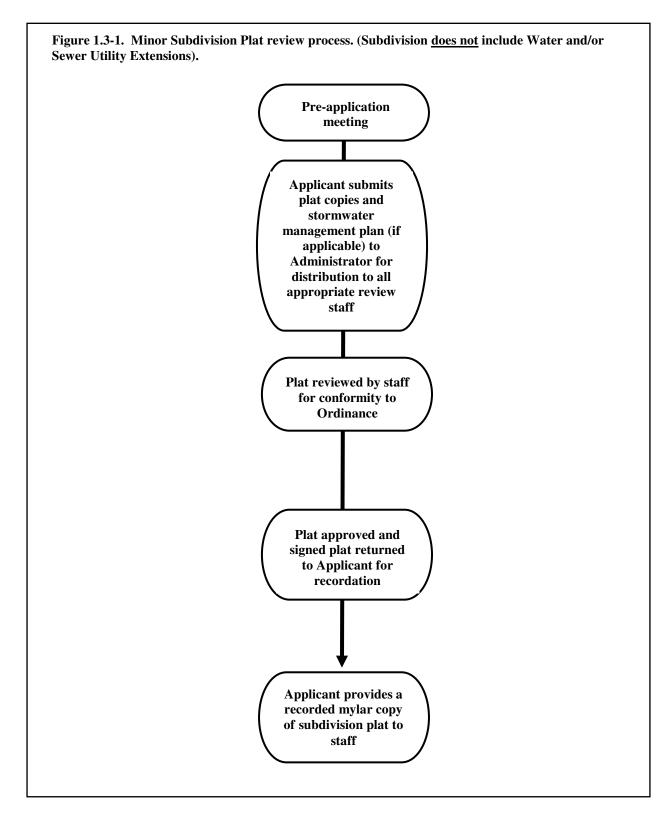
F. FINAL PLAT APPROVAL.

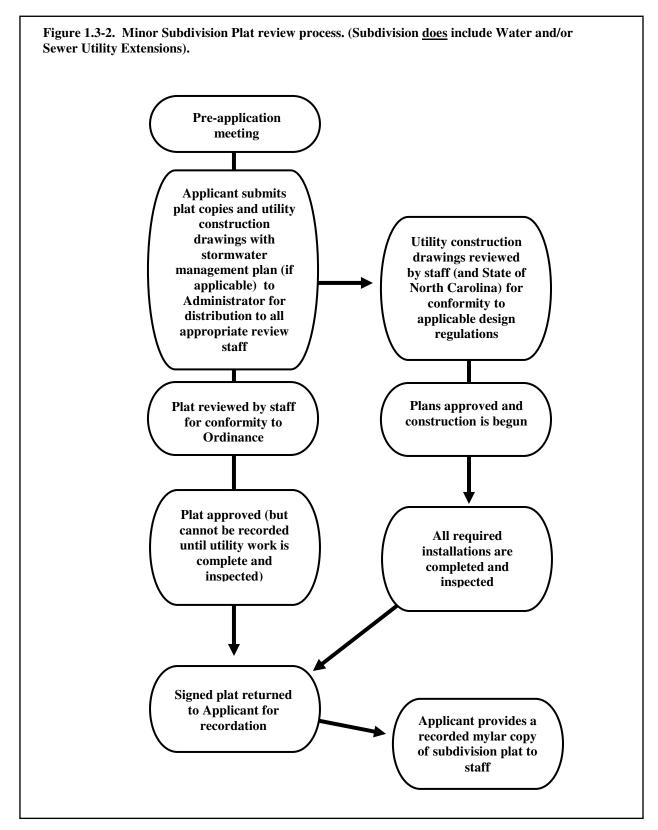
a. The Administrator, upon consultation with the Director of Public Works or their designee shall render a determination as to whether the plat is approved, approved with conditions or denied pursuant to § 1.2 of this Ordinance and NCGS § 160A-372. The application shall be processed within the time period specified in Column (C) of Table 1.1. If a plat is approved, the Administrator (Planning Director) and the Director of Public Works or their designee shall certify such approval by signing the plat. If disapproved, the Administrator shall advise the subdivider of such action and shall indicate the reasons for denial.

G. RECORDING A FINAL PLAT.

1. Within 30 days of final plat approval, the applicant shall file the plat with the Register of Deeds as provided by law. The final plat approval shall expire within the above-referenced time period, unless the Administrator has granted an extension. The Administrator may grant up to two extensions of final plat approval, each of up to six (6) months. Failure

- to record the final plat within the time frame noted shall cause the final plat approval to be void.
- 2. The applicant shall return a reproducible (mylar) copy of the recorded plat to the office of the Administrator.
- 3. No zoning clearance permit or building permit may be issued or approved until the expiration of ten (10) business days after a final plat has been recorded. The purpose of this time period is to permit the assignment of addresses and P.I.N.s (Parcel Identification Numbers) in the Land Records GIS office of Stanly County.





1.4 MAJOR SUBDIVISIONS.

A. MAJOR SUBDIVISIONS DEFINED.

1. All land subdivisions that are not exempted by state statute or previously described under the minor subdivision procedures shall be processed as a major subdivision.

B. GENERAL SUBMISSION REQUIREMENTS.

Applications for sketch plat and final plat approval shall be submitted to the Administrator for completeness review. Appendix B outlines the information that is to be submitted with an application for any type of subdivision plat. The Administrator shall determine whether the application is complete and complies with the submission requirements set forth in Appendix If the application is incomplete or the submission requirements have not been complied with, the Administrator shall so notify the Applicant, specifying the deficiencies. Incomplete and/or non-compliant submissions shall not be processed.

C. SKETCH PLAT SUBMISSION PROCEDURES FOR MAJOR PLATS.

The applicant shall schedule an appointment and meet with the Administrator to discuss a sketch plan. The Administrator shall also advise the applicant, when appropriate, to discuss the proposed subdivision with those officials who must eventually approve those aspects of the subdivision plat coming within their jurisdiction.

The Administrator shall issue a Notice to Proceed only if the sketch plat complies with all applicable laws governing the subdivision of land and upon recommendation from the Director of Public Works or their designee. The approval shall include, as appropriate, recommended changes in the sketch plat to be incorporated into the preliminary plat to assist the applicant in obtaining preliminary plat approval from the Town Council. Administrator determines that the sketch plat does not comply with all applicable laws governing the subdivision of land and the applicant refuses to modify the sketch plat, the Administrator shall issue a Notice of Noncompliance. The Administrator shall issue either the Notice to Proceed or a Notice of Noncompliance not later than twenty (20) days after the date on which the sketch plat was submitted to the Administrator. After receipt of a notice of approval, the applicant shall be eligible to file an application for approval of a preliminary plat, as provided in these regulations, before filing for final subdivision plat approval.

D. PRELIMINARY PLAT SUBMISSION PROCEDURES FOR MAJOR PLATS.

- 1. If the Administrator has issued a Notice to Proceed for a sketch plat for a major subdivision, then the subdivider may proceed with the preparation of a preliminary plat.
- 2. Approval of a Preliminary Plat shall be required for any tract where the eventual platting of the property involves a major subdivision. No final plat shall be approved until a Preliminary Plat for the property has been approved.
- 3. Appendix B establishes the information that is to be submitted with an application for approval of a Preliminary Plat.
- 4. Upon final approval, a Preliminary Plat shall be made a matter of record as follows:
 - a. The reasons for approval, disapproval, or approval with conditions shall be maintained on file with the Administrator.
 - b. The approved plat shall be indexed and filed by the Administrator.

E. SCOPE OF PRELIMINARY PLAT APPROVAL.

- 1. Approval of the preliminary plat by the Town Council shall allow a subdivider to proceed with:
 - the preparation of the final plat;
 - site preparation/grading (subject to

obtaining Grading Permit and/or Erosion Control Permit as required and

- the installation of required improvements (subject to approval of construction drawings as described in § 1.4.E.7, below).
- 2. Approval of the preliminary plat by the Town Council without approved construction plans as set forth in §1.4.K shall not constitute the necessary approval for submittal of the final plat.
- 3. Should the plat be approved subject to conditions or labeling corrections, the plat shall be revised and resubmitted to the Administrator with all corrections within 60 days of the Town Council's approval. Failure to return a corrected plat within this time period shall constitute a violation and shall be remedied in accordance with Section 1.6 of this Ordinance. Additionally, no final plat may be approved until a corrected copy of the preliminary plat has been filed with the Administrator.
- 4. The preliminary plat shall serve as a guide in the preparation of the final subdivision plat, which must be submitted for final approval and recordation upon fulfillment of the requirements of this chapter.
- 5. The preliminary plat shall be valid for the period prescribed by Table 1.4-1 herein. A preliminary plat shall become void if a final plat is not approved within the specified time period. Final Approval of a phase or portion of a preliminary plat shall re-establish the date for measuring the time period of a preliminary plat approval.
- 6. The Town Council may approve a staging plan extending the effective period of the preliminary plat approval up to two (2) years where it is the intent of the landowners to proceed to final plats covering only a portion of the tract at any one time. Beyond two (2) years, the applicant shall resubmit the preliminary plat to the Administrator for review by the Planning and Zoning Board and Town Council.

Table 1.4-1 Time Limits for Major Subdivision Plat Approvals

Time Limit of

Approval	
Preliminary Plat	Two years to get
	Final Plat approved
Final Plat	30 days to record

7. The Town Council may grant a oneyear extension after a review and recommendation by the Planning and Zoning Board. After expiration of a one-year extension, a previously approved preliminary plat shall become void.

F. REVISING APPROVED PRELIMINARY PLATS.

1. **Minor Amendments.**

Type of Approval

The Administrator shall have the authority to approve the following deviations from an approved preliminary plat and subject to the conditions below and as listed in § 1.4.F.2:

- A change in the location of not more than ten percent (10%) of the number of lots;
- A change in the location of any part of open space acreage of not more than ten percent (10%) of the gross acreage; or
- A change in the location of any part of proposed street alignment and lot configuration of not more than ten percent (10%) of the gross acreage so long as the number of external access points is not decreased and the minimum street connectivity ratio is maintained.
- changes are restricted to within internal parcel boundaries and shall not affect external property lines.
- 2. All other changes to an approved Preliminary Plat that do not meet the standards of this § 1.4.G shall require the filing and approval of a new Preliminary Plat.

G. FINAL PLAT SUBMISSION PROCEDURES FOR MAJOR PLATS.

- 1. There shall be a final plat for each subdivision which receives preliminary plat approval. No final subdivision plat shall be recorded until a final plat has been approved as provided in this Section.
- 2. The materials required by Appendix B shall be submitted to the Administrator for a determination as to whether it complies with the approved preliminary plat. The subdivider may submit final plat copies for only that portion of the approved preliminary plat which is proposed for recordation and development at that time, if such portion conforms to all requirements of this Article. The final plat shall conform to the approved preliminary plat. Any deviation from the approved preliminary plat which does not constitute a Minor Amendment as set forth in § 1.4.F.1, shall require additional review the Planning and Zoning Board and approval by the Town Council.
- 3. The Administrator may find the application incomplete if 1) any of the information required for Final Plats in Appendix B is not provided; 2) the final plat does not conform to the conditions attached to approval of the preliminary plat; or 3) the plat is in conflict with the provisions of this Ordinance and no variance been approved.
- 4. Upon submittal of the copies of the final plat and other required materials, the Administrator shall review the application for completeness and shall initiate and coordinate review by affected Town and state agencies in order to determine substantial compliance with the approved preliminary plat and general compliance with the provisions of this ordinance and other applicable laws and regulations.
- 5. The final plat and related materials shall be approved or disapproved by the Administrator within the time period set forth in Table 6.1-1 of this Article. Approval shall be in the form of a written letter to the subdivider (or contact person as listed on application) advising that the final plat meets all Town and state requirements and that the original of the final plat may be submitted to the Administrator.

- 6. The Administrator shall sign the plat. The action of the Administrator shall be noted on all copies of the final plat to be retained as required for records or further action of the department or other affected agencies of the Town or state. Following execution of the final plat, the applicant shall record it with the Register of Deeds.
- 7. Except as provided in § 1.4.O Subdivision Improvement Agreements, all applicants shall be required to complete, to the satisfaction of the Administrator and Director of Public Works or their designee, all street, sanitary, and other public improvements of the subdivision as required by this Ordinance before the final plat is recorded.
- 8. As a condition of Final Plat approval, the Administrator may require the applicant to:
- a. In the event the applicant is unable to complete the required improvements, and such improvements are deemed necessary for the preservation of the public health and safety, the Town may compel the delivery of the deed and guarantees in order to complete the improvements as required.
- 9. The final subdivision plat application shall be accompanied by all formal irrevocable offers of dedication to the public of all streets, local government uses, utilities, parks, and easements, in a form approved by the Town Attorney; and the subdivision plat shall be marked with a notation indicating the formal offers of dedication as follows:

The owner, or his representative,
hereby irrevocably offers for
dedication to the Town all the
streets, uses, easements, parks and
required utilities shown on the
subdivision plat and construction
plans in accordance with an
irrevocable offer of dedication
dated, and recorded
in the Register of Deeds for Stanly
County.
Ву
Owner or Representative

Date

The applicant shall deliver a full covenant and warranty deed to all dedicated lands and improvements in proper form for recording.

- 10. In addition to the criteria as set forth in § 1.2 of this Ordinance, the Administrator shall not approve a final plat unless and until satisfactory evidence is filed that the final plat is in a form acceptable for recording with the Register of Deeds, and that all improvements have been satisfactorily installed or Subdivision Improvement Agreements have been signed by the applicant. The subdivider will also be required to submit a final subdivision plat fee, payment of all design costs for improvements, and appropriate performance surety.
- 11. The final plat shall comply with any staging or sequence plan set forth in the preliminary plat.
- 12. The applicant shall place reference monuments in the subdivision as required by NCGS § 47-30.

H. PHASING OF A PRELIMINARY PLAT.

Whenever a subdivider applies for approval of a final plat which contains only a portion of the land encompassed in the approved preliminary plat, the final plat shall coincide with phase lines as established on the preliminary plat. Phasing of a preliminary plat shall not be permitted unless the phase lines are established and approved under the action of the Town Council.

I. RECORDING A FINAL PLAT.

- 1. Within the time period prescribed by Table 1.4-1 of this Ordinance, after final plat approval, the applicant shall file the plat with the Register of Deeds as provided by law. The final plat approval shall expire within the above-referenced time period, unless the Administrator has granted an extension. Failure to record the final plat within the time frame noted shall cause the final plat approval to be void, and shall require a new application.
- 2. The applicant shall return a reproducible (mylar) copy of the recorded plat to

the office of the Administrator.

3. **Plat Review Officer.** Final plats for major subdivisions shall be reviewed by a Review Officer in the same manner as set forth in NCGS 47-30 (g) a

J. SCOPE OF APPROVAL FOR FINAL PLAT.

- 1. Approval of the final plat for a subdivision or section thereof shall not be deemed to be acceptance by the Town or state of any street, alley, public space, utility or other physical improvements shown on the final plat and engineering plans for the maintenance, repair or operation thereof. (See § 1.4.M for acceptance).
- 2. No zoning clearance permit or building permit shall be issued or approved until the expiration of ten (10) business days after a final plat has been recorded. The purpose of this time period is to permit the assignment of addresses and P.I.N.s (Parcel Identification Numbers) in the Land Records office of Stanly County.

K. CONSTRUCTION PLANS.

- Following approval of the Preliminary Plat, the applicant shall have prepared, by a professional engineer, registered in the State of North Carolina, construction plans, consisting of complete construction drawings specifications of all easements, streets, traffic control devices, street lights, sanitary sewers, storm water facilities, water system facilities, sidewalks and other improvements required by Appendix C of this Ordinance and any additional technical manuals as adopted by the Town. Construction plans shall be submitted to the Director of Public Works or their designee for review and approval as an administrative permit. All improvements required pursuant to these regulations shall be constructed in accordance with the applicable requirements of Ordinance, and, where applicable, requirements and authorization of the appropriate state agency, utility company or local franchisee.
- 2. The Administrator shall delegate the authority to review and approve all construction plan applications to the Director of Public Works or their designee.

All installations of improvements shall conform to the approved construction plans. If the applicant chooses to make modifications in and/or specifications construction, such changes shall be subject to review and approval by the Director of Public Works or their designee. It shall be the responsibility of the applicant to notify the Administrator in advance of any changes to be made from the approved drawings. In the event that actual construction work deviates from that shown on the approved construction plans, such unapproved work shall constitute a violation of this Ordinance and shall be remedied in accordance with Section 1.6. The applicant shall be required to correct the installed improvements to conform to the approved construction plans. In addition, the Administrator may take such other actions as may be deemed appropriate including, but not limited to, revocation of permits already issued and/or withholding of future approvals and permits until the violation is corrected.

4. **As-Built Drawings**.

Prior to final inspection of the required improvements, the applicant shall submit to the Administrator one (1) electronic version and two (2) prints of as-built engineering drawings for each of the required improvements that have been completed. Each set of drawings shall be re-certified by the applicant's engineer indicating the date when the as-built survey was made.

As-built drawings shall show the constructed vertical elevation, horizontal location and size of all sanitary and storm sewers, manholes, inlets, junction boxes, detention basins and other appurtenances or elements of the sewerage and storm drainage systems constructed to serve the subdivision. conjunction with the submittal of engineering plans and specifications, the subdivider shall be required to demonstrate compliance with the Sedimentation Control Standards of the overall area proposed to be developed. The subdivider shall cause all grading, excavations, open cutting and similar land surface disturbances to be mulched, seeded, sodded or otherwise protected to ensure compliance with the County's Sedimentation Control Standards. No work shall be initiated relative to the preparation of land or the installation of general improvements until such time as all aspects of the subdivider's engineering plans and sedimentation control proposals have received approval.

- b. As-built drawings shall depict water lines, valves, fire hydrants and other appurtenances or elements of the water distribution system constructed to serve the project. Such information shall include the horizontal location and size of water lines and location and description of valves with dimensional ties.
- c. As-built drawings shall depict the location of all street rights-of-way, alignments, widths and vertical elevations.
- d. As-built drawings shall show all control points and monumentation.

L. INSPECTION OF IMPROVEMENTS.

- 1. During the preparation of land and the installation of general improvements, periodic inspections shall be made to ensure conformity with the approved plans, specifications and standards. Appropriate agencies of the Town and state may make inspections at any time during the progress of work.
- 2. All improvements required by these regulations shall be inspected prior to acceptance by the Town. Where inspections are made by individuals or agencies, other than the Director of Public Works or their designee, the applicant shall provide the Director of Public Works or their designee with written reports of each final inspection. The developer shall pay for a third party inspector acceptable to the town to perform daily inspections on all construction performed. (Appendix C)
- 3. Prior to beginning construction, the applicant shall arrange with the Director of Public Works or their designee a preconstruction meeting for the purpose of coordinating construction activities.
- 4. It shall be the responsibility of the applicant to notify the Director of Public Works or their designee of the commencement of construction of improvements one (1) full working day prior thereto. Inspections shall be required at each of the following stages of

construction or as otherwise determined through and owner contract or development improvement agreement:

Site grading/erosion control completion

Underground utility installation

Subgrade preparation prior to aggregate base installation

Aggregate base compaction

Concrete curb and gutter installation

Bituminous binder placing

Final surfacing prior to seal coat

5. The applicant or the bonded construction contractor shall bear full and final responsibility for the installation and construction of all required improvements according to the provisions of these regulations and the standards and specifications of other public agencies.

M. ACCEPTANCE OF IMPROVEMENTS.

- 1. Approval of the installation of improvements by the Director of Public Works or their designee shall not constitute acceptance by the Town of the improvement for dedication purposes. The installation of improvements in any subdivision shall, in no case, serve to bind the Town to accept such improvements for maintenance, repair or operation thereof. Such acceptance shall be subject to the existing regulations concerning the acceptance of each type of improvement.
- 2. **Easements.** The specific standards for acceptance of easements shall be subject to the technical design standards of this Ordinance and any other adopted policy or manual of the Town. All easements shall be in full compliance with this Ordinance prior to acceptance.
- 3. The Town shall not have any responsibility with respect to any street, or other improvement, notwithstanding the use of the same by the public, unless the street or other improvements have been accepted.

- 4. Only when improvements have been constructed in accordance with the requirements and conditions of these regulations and the specifications of this Article, a minimum of 80% build-out along the public street has been achieved, and the applicant has submitted asbuilt drawings to the Director of Public Works or their designee, shall the Town Council accept the improvements for maintenance by the Town, except that this shall not apply to improvements maintained by another entity.
- 5. These provisions shall not be construed to relieve the subdivider or the subdivider's agent or contractor of any responsibility in notifying any agency for the Town of completed work and formal request for inspection of same. The agency having jurisdiction shall inspect and approve all completed work prior to the release of any applied performance sureties.

N. SITE CLEANUP.

1. The applicant shall be responsible for removal of all equipment, material, and general construction debris from the subdivision and from any lot, street, public way or property therein or adjacent thereto. Dumping of such debris into sewers, onto adjacent property or onto other land in the Town is prohibited.

O. SUBDIVISION IMPROVEMENT AGREEMENTS.

- 1. The Administrator shall delegate the authority to review and approve all subdivision improvement agreements to the Director of Public Works or their designee.
- The Director of Public Works or their designee may delay the requirement for the completion of required improvements prior to recordation of the Final Plat if the applicant Subdivision Improvement enters into a Agreement by which the applicant covenants and agrees to complete all required on-site and offsite public improvements no later than one (1) year following the date upon which the final plat is recorded. Such period may be extended for up to an additional six (6) months upon its expiration at the discretion of the Director of Public Works or their designee. The Applicant shall bear the responsibility to prepare a

Subdivision Improvement Agreement. The Town Attorney shall approve any Subdivision Improvement Agreement as to form.

- 3. In order to provide for emergency access, no Subdivision Improvement Agreement shall be approved, and no performance guarantee shall be accepted, until the Base Course for the streets within the applicable phase for which a final plat is proposed has been installed.
- 4. At the discretion of the Director of Public Works or their designee, the Director of Public Works or their designee may enter into a subdivision improvement agreement with the applicant for a development containing multiple final plats concerning the timing and sequence of roadway, water, wastewater, drainage, public school, and park or open space dedication and improvements. Notwithstanding any provision in this Ordinance to the contrary, the subdivision improvement agreement shall determine the time when the required improvement or dedication for multiple final plat developments shall occur.
- 5. **Performance Security.** Whenever the Director of Public Works or their designee permits an applicant to enter into a Subdivision Improvement Agreement, the applicant shall be required to provide sufficient security to ensure completion of the required public improvements, including, but not limited to, stormwater facilities. The security shall be in the form of an irrevocable letter of credit, cash escrow or a surety bond.
- 6. The letter of credit, cash escrow or surety bond shall be in an amount approved by the Director of Public Works or their designee as reflecting 125 percent of the cost of the improvements in the approved construction plan and shall be sufficient to cover all promises and conditions contained in the Subdivision Improvement Agreement.
- 7. In addition to all other security, when the Town participates in the cost of an improvement, the applicant shall provide a performance bond from the contractor, with the Town as a co-obligee.
- 8. The issuer of any surety bond shall be subject to the approval of the Town Attorney and the Director of Public Works or their designee.

- 9. If security is provided in the form of a cash escrow, the applicant shall deposit with the Town Finance Director a cashier's or certified check endorsed to the escrow agent for a face value in an amount not less than the amount specified by the Director of Public Works or their designee.
- 10. The surety bond or cash escrow account shall accrue to the Town for administering the construction, operation and maintenance of the improvements.
- 11. Where oversized facilities are required, the Director of Public Works or their designee and applicant shall specify a reimbursement procedure in the Subdivision Improvement Agreement.
- 12. **Release of Performance Security.** Upon completion of all improvements as covered by the Subdivision Improvement Agreement, the Director of Public Works or their designee (or his/her designee) shall inspect the work. If the Director determines that the work is satisfactory and complete, the letter of credit, cash escrow, or surety bond shall be released. The Director shall also require evidence from the subdivider that all contractors have been paid in full prior to the release of the performance security.

13. Failure to Complete Improvements.

- If a Subdivision Improvement Agreement has been executed and security has been posted and required public improvements are not installed pursuant to the terms of the Agreement, the Director of Public Works or their designee may:
- a. Declare the Agreement to be in default thirty days prior to the expiration of the guarantee instrument, and require that all public improvements be installed regardless of the extent of completion of the development at the time the agreement is declared to be in default;
- b. Obtain funds pursuant to the surety and complete the public improvements by itself or through a third party;
- c. Assign its right to receive funds pursuant to the surety in whole or in part to any third party, including a subsequent owner of the subdivision or addition for whom the public

improvements were not constructed, in exchange for the subsequent owner's Agreement to complete the required public improvements; and/or

d. any other rights available under the law.

P. MAINTENANCE GUARANTEE.

- 1. The Administrator shall delegate the authority to review and approve all maintenance bonds to the Director of Public Works or their designee.
- 2. The applicant shall guarantee the improvements against defects in workmanship and materials for a period of one (1) year after the final lift of asphalt has been installed. In exceptional situations, where undue hardship would otherwise result and the shorter term would not be inconsistent with the purposes of this Ordinance, the Director of Public Works or their designee may approve a shorter-term maintenance guarantee. The maintenance guarantee shall be secured by a surety bond or cash escrow in an amount reflecting five (5) percent of the cost of the completed improvements.
- 3. The applicant shall construct and pay for all costs of temporary improvements required by the Director of Public Works or their designee and shall maintain said temporary improvements for the period specified by the Director of Public Works or their designee.
- 4. Thirty (30) days prior to the expiration of the maintenance guarantee instrument, if any defects in workmanship and/or materials are not repaired to the satisfaction of the Director of Public Works or their designee, the subdivider shall be required to make all necessary repairs immediately.

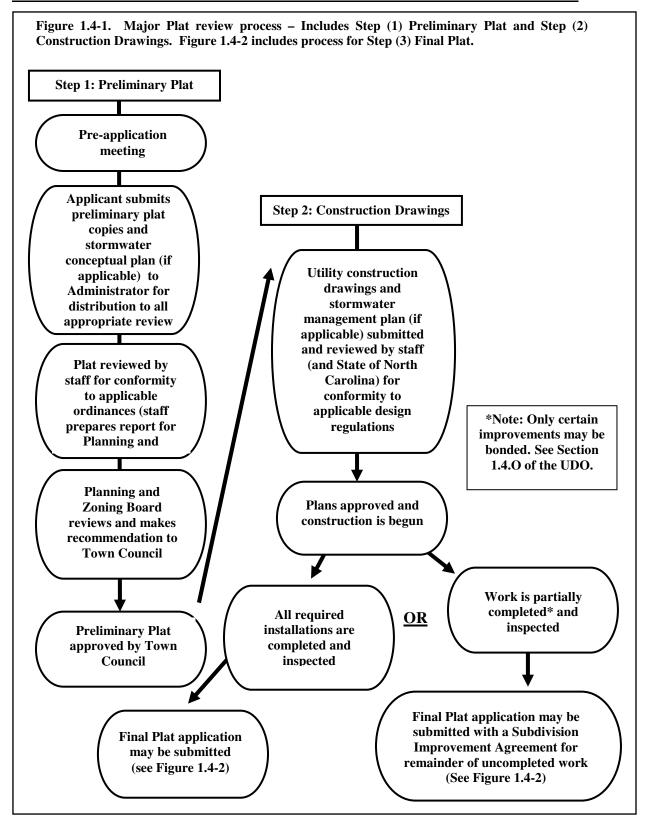
Q. SUBDIVISION EXCEPTIONS. (Applies Only to Preliminary Plats for Major Subdivisions).

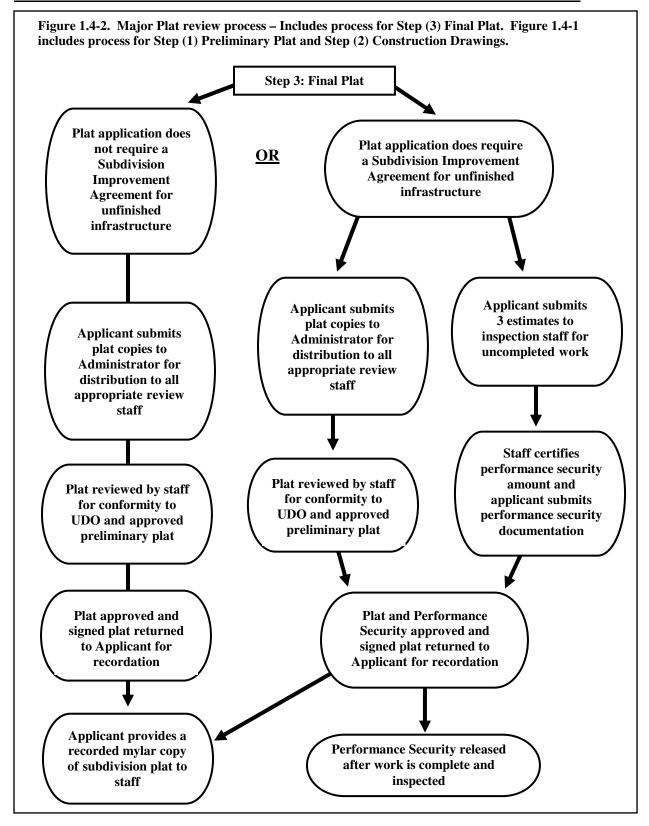
1. Where the Town Council finds that extraordinary hardships or practical difficulties may result from strict compliance with these regulations and/or the purposes of these

- regulations may be served to a greater extent by an alternative proposal, it may approve exceptions to these subdivision regulations so that substantial justice may be done and the public interest secured, provided that the exception shall not have the effect of nullifying the intent and purpose of these regulations; and further provided that the Town Council shall not approve exceptions unless it shall make findings based upon the evidence presented to it in each specific case that:
- a. The granting of the subdivision exception will not be detrimental to the public safety, health, or welfare or injurious to other property;
- b. The conditions upon which the request is based are unique to the property for which the relief is sought and are not applicable generally to other property;
- c. Because of the particular physical surroundings, shape or topographical conditions of the specific property involved, a particular hardship to the owner would result, as distinguished from a mere inconvenience, if the strict letter of these regulations is carried out;
- d. The relief sought will not in any manner vary the provisions of the Comprehensive Plan, or Official Map, except that those documents may be amended in the manner prescribed by law.
- 2. In approving a subdivision exception, the Planning and Zoning Board and Town Council may require such conditions as will, in its judgment, secure substantially the purposes described in § 1.2 of this Ordinance.
- 3. Application Procedure for Subdivision Exception. A petition for a subdivision exception shall be submitted in writing by the subdivider at the time when the preliminary plat is filed for consideration. The petition shall state fully the grounds for the application and all of the facts relied upon by the petitioner.
- 4. The Planning and Zoning Board shall first consider the application at a public meeting and the Town Council shall hold a public hearing and shall approve, approve with conditions, or

deny the Subdivision Exception. Said hearings before the Planning and Zoning Board shall be advisory and the Town Council shall be considered a quasi-judicial proceeding.

5. The applicant may appeal the decision of the Planning and Zoning Board to the Town Council by filing a Notice of Appeal with the Administrator. If the applicant submits a Notice of Appeal, the Administrator shall schedule the application for a hearing before the Town Council. The Town Council shall consider the appeal of the decision of the Planning and Zoning Board at a public hearing and shall approve, approve with conditions or deny the application for a variance. Said hearings before the Town Council shall be considered a quasi-judicial proceeding.





1.5 OPEN SPACE STANDARDS.

A. APPLICABILITY

1. The provisions of this section shall apply to an application for a major subdivision plat approval.

2. Connection to Public Open Space. The Administrator may require connection to a community open space network and/or trails system if the proposed development is adjacent to the boundary of an established community public open space as included in the Stanly County Land Use Plan or relevant document as amended, which is hereby incorporated by this reference as if set forth in its entirety herein. The open space/trail system shall be maintained by the applicant or subsequent owners provided, however, that the applicant may request to publicly dedicate any park or trail specifically delineated in the *Parks and Trails Plan*.

B. PRESERVATION OF OPEN SPACE.

- 1. Required open space shall be reserved for any major subdivision of land within the zoning districts set forth in column "A" of Table 1.5-1 based upon the percentage of net acres in the proposed development corresponding the zoning district as set forth in Column "B" in Table 1.5-1 hereto.
- 2. **Exemption.** Subdivisions with less than 3 dwelling units, located within 1/4th of a mile of walking distance from an existing town park may be exempt from the requirements of this Section 1.5.B.1. Subdivisions with 3 or more dwelling units shall not be exempt.
- 3. Open-space areas shall be maintained so that their use and enjoyment as open space are not diminished or destroyed. Open-space areas may be owned, preserved, and maintained as determined by the Town Council by any of the following mechanisms or combinations thereof:
 - a. Dedication of open space to the Town, an appropriate public agency, or a non-profit entity (such as a land conservancy) if such an agency or entity is willing to accept the dedication and is financially capable of maintaining such open space.

- b. Common ownership of the open space by a property owner's association which assumes full responsibility for its maintenance. The restrictive covenants shall provide that, in the event the homeowner's association fails to maintain the open space according to the standards of this Ordinance, the Town may, following reasonable notice:
 - 1. demand that deficiency of maintenance be corrected; or
 - 2. enter the open space to maintain same. The cost of such maintenance shall be charged to the homeowners association. Delinquent charges may be attached as a tax lein as allowed by law.

C. OPEN SPACE CHARACTERISTICS.

Land designated as open space shall be maintained as open space and may not be separately sold, subdivided, or developed except as provided below.

1. Open Space Provisions and Maintenance Plan Required.

Any areas reserved as open space shall be indicated on a preliminary and/or final subdivision plat. An Open Space Provision and Maintenance Plan shall be submitted as a part of the application for development approval including the project phasing schedule. This plan shall designate and indicate the boundaries of all open-space areas required by this Ordinance. The plan shall:

- a. Designate areas to be reserved as open space. The specific design of open-space areas shall be sensitive to the physical and design characteristics of the site.
- b. Designate the type of open space which will be provided (passive or active). Passive and Active open space are defined as:
 - Active Open Space Any park and recreational facility that is not dependent upon a specific environmental or natural

resource, which is developed with recreation and support facilities that can be provided anywhere for the convenience of the user. Active open space areas are not limited to. include. but playgrounds, bicycle trails, walking/exercise trails, baseball softball fields, football or soccer fields, basketball courts, swimming pools, clubhouses, equestrian facilities, and tennis courts.

- Passive Open Space Areas in and located due to the presence of a particular natural or environmental setting and which may include conservation lands providing for both active and passive types of resourcebased outdoor recreation activities that are less formalized or program-oriented than activity-based recreation. Passive open space means and refers to activities requiring a natural condition that cannot easily be duplicated by man and includes, but is not limited to, boating, fishing, nature trails and nature study areas.
- c. Specify the manner in which the open space shall be perpetuated, maintained, and administered.
- d. The types of open space which may be provided to satisfy the requirements of this Ordinance, together with the maintenance required for each type, are as follows:
 - 1. Passive open space maintenance is limited to removal of litter, dead tree and plant materials (that is obstructing pedestrian movement), and brush; weeding and mowing. Natural water courses are to be maintained as free-flowing and devoid of debris. Stream channels shall be maintained so as not to alter floodplain levels.
 - 2. Active open space areas shall be accessible to all residents of the development and shall be maintained by the developer, and or the property or homeowner's association.

2. Greenways.

Greenways connecting residences, schools and recreational areas are encouraged. Maintenance is limited to a minimum removal and avoidance

of hazards, nuisances, or unhealthy conditions.

a. If a subdivision occurs along a corridor that has been identified by the adopted Bicycle, Pedestrian, and Trail/Greenway Plan as having a future greenway, the subdivider shall be responsible for developing the greenway as part of the subdivision process. The greenway shall, at a minimum, meet the standards set forth in Section 1.5.C.3.g.4 of this Ordinance. The acreage associated with the 25' easement may count toward the acreage required for Public Open Space in Section 1.5.E.

3. (reserved)

d. Spacing and Dimensional Limitations.

In order to ensure that all designated open space has suitable size, location, dimension, topography and general character, and proper road and/or pedestrian access, as may be appropriate, to be usable open space, the following standards shall apply.

- 1. Open space should be within one-fourth (1/4) of a mile from any lot upon which a dwelling is intended to be built.
- 2. The minimum dimension for usable open space shall be twenty five (25) feet in width.
- 3. The percentage of open space comprised of inaccessible land as defined in Table 1.5-1 shall not exceed the amount set forth in column (D) of Table 1.5-1.
- e. A maximum of 10% of the overall required active open space shall be located in the flood plain.

f. Use of Stormwater Detention Basins.

Stormwater retention areas or detention basins which may be required shall not qualify as an open space area. These areas shall be considered inaccessible open space. (See Table 1.5-1)

g. Required Active Open Space

1. Subdividers shall be responsible for making certain improvements to the land they

dedicate as open space within their development for park, playground and public active open space purposes as follows:

- 2. A minimum of .05 acres of active open space per dwelling unit (lot) shall be provided for all subdivisions. For example, a subdivision containing 100 dwelling units shall be required to provide 5 acres of active open space for the development (.05 x 100 lots = 5 acres). Active open space shall be considered a part of the overall open space required for the development. (See Table 1.5-1 for open space requirements.)
- 3. Subdividers shall provide finish grading and turf establishment for all disturbed areas and provide landscaping and/or screening.
- 4. All proposed trails shall be a designed at a minimum width of 10' and shall be paved. In addition, a 25' easement shall be provided to the Town of Badin for any trail systems that are part of the proposed Town greenway system.

D. ACCESS TO OPEN SPACE.

- 1. All areas to be preserved for open space be accessible to pedestrians by one of the following:
 - frontage (width as required in this Section) on a public street right-of-way;
 - recorded pedestrian easement (min. 15' wide); or
- 2. Upon review of the design by the Administrator, additional pedestrian access points may be required.

E. PUBLIC OPEN SPACE

1. Dedication Generally; Fee in Lieu of Dedication Generally

a. All major residential subdivision proposals shall, prior to final approval of the preliminary plat, dedicate a portion of such land, as set forth in this Ordinance, for the purpose of public parks, recreation, greenways and open space sites to serve the residents of the neighborhood in which the subdivision is located as well as the Town of Badin.

b. As an alternative to the dedication of a portion of such land by the subdivider and where it is determined by the Town Council that a dedication of land is not feasible in a given plat or incompatible with the Town's Land Use Plan, the subdivider may make provision for an equitable amount of land in another location, or pay to the Town a fee in lieu of dedication as provided in Section 1.5.E.6.

2. Criteria for Dedication

- a. All land dedicated for recreation and park development shall substantially meet the following criteria:
- b. Unity: The dedicated land shall form a single parcel of land except where the Planning Board determines that a connecting path or strip of land is in the public interest, and in which case the path shall not be less than 25 feet wide.
- c. Shape: The shape of the dedicated parcel of land shall be sufficiently square or round to be usable for recreational activities such as softball, tennis, etc.
- c. Location: The dedicated land shall be located so as to reasonably serve the recreation and open space needs of the subdivision for which the dedication was made and shall bear a reasonable relationship to the use of the area by the future inhabitants of the subdivision or residential development.
- d. Access: Public Access to the dedicated land shall be provided either by adjoining street frontage or public easement of at least thirty (30) feet in width.
- e. Topography: No more than one quarter of the gross land dedicated may be comprised of land deemed to be inaccessible per Table 1.5-1 or within the 100-year floodplain. This requirement shall be waived if greenway trails are being proposed as part of the Public Open Space dedication, so long as the requirements of Section 1.5.C.2.a are met.
- f. Usability: The dedicated land shall be usable for recreation; lakes may not be included in computing dedicated land area. Where the Planning Board determine that recreational needs are being adequately met, either by other dedicated parcels of land or existing recreational

facilities, then land that is not usable for recreation may be dedicated as open space.

g. Plans: Municipal and County plans shall be taken into consideration when evaluating land proposals for dedication.

3. Criteria for Determining Dedication and Fee

- a. Whether the Town Council accepts the land dedication or requests payment of a fee in lieu thereof, or a combination of both, shall be determined by consideration of the following:
 - 1. Recommended improvements in the Parks and Recreation Master Plan and the Comprehensive Bicycle, Pedestrian, and Greenway Plan.
 - 2. Topography, geology, soils, access and location of land in the subdivision available for dedication:
 - 3. Size and shape of the subdivision and land available for dedication; and,
 - 4. The recommendation of the Planning Board and recommendations from the Parks and Recreation Advisory Board.

4. Procedure for determining between dedication, combination of dedication and fee, and fee in lieu of dedication

- a. The procedure for determining whether the subdivider is to dedicate land, pay a fee, or both, shall be as follows:
- 1. Subdivider At the time of filing a preliminary plat for approval, the owner of the property shall, as part of such filing, indicate whether he desires to pay a fee in lieu thereof. If the desire is to dedicate land for this purpose, the dedicated area shall be shown on the preliminary plat.
- 2. Action of Town At the time of the preliminary plat approval, the Planning Board shall recommend, based upon staff recommendations, the Town Council shall determine as part of such approval, whether to require a dedication of land within the subdivision or accept payment of a fee in lieu

thereof or a combination of both. In cases where the amount of open space is less than one third acre (0.33ac) the Planning Board may require fee payment as the only option.

Prerequisites for approval of final plat – Where dedication is required, such dedication shall be shown upon the final plat submitted for approval. Where fees are required, the same shall be deposited with the Town prior to the recording of any final plat.

5. Computation of size of area required for dedication

a. The amount of land required to be dedicated is to be computed on the basis of the following formula: Area to be dedicated (in acres) equals 1/35 of an acre times the number of dwelling units or lots, whichever is greater.

6. Computation of fee payable in lieu of dedication

a. Where a fee is paid in lieu of dedication, the amount of such payment shall be the product of the number of acres to be dedicated and the average fair market value of the land being subdivided at the time of submission of the preliminary subdivision plat. Fair market value shall be determined by the Town Council on the advice of the Planning Board based upon current appraisals and acceptable to the subdivider.

7. Use by Town; sale by Town; use of funds received in lieu of dedication

- a. The land received by the Town under this ordinance shall be used only for the purpose of providing open space, park and recreational areas, but shall not be so restricted should the Town decide to sell such land as provided by the following paragraph.
- b. The Town shall have the right to sell any land dedicated to the Town for park and recreation purposes on finding by the Planning Board and the Town Council that a particular piece of property is not feasible or incompatible with the Town's Parks and Recreation Master Plan.
- c. Fees collected in lieu of dedications and

any proceeds from such transactions or sales shall be held in a special fund by the Town, and the funds shall be used by the Town for the purpose of acquiring or developing recreation, parks, greenways, or open space areas as shown in the Parks and Recreation Master Plan or the Comprehensive Bicycle, Pedestrian, and Greenway Plan, and for no other purposes.

8. Special committee to settle disagreements between Town and subdivider

- a. In the event that the Town and the subdivider of land cannot agree upon the location, terrain, size, or shape of the land necessary to be dedicated for a neighborhood recreation area, or cannot agree upon the details of provisions for an equitable amount of land in another location or where there is any disagreement between the Town and the subdivider, including the amount of the fee in lieu of land, such disagreement shall be determined by a special committee.
- b. One (1) member of the committee shall be a professional land appraiser and shall be appointed by the Town Council. The second member shall be a professional land appraiser and shall be appointed by the subdivider. These two members shall appoint a third member. The committee shall view the land and hear the contentions of both the Town and the subdivider. The decision of the committee shall be by majority vote and shall be certified to the Town Council within forty-five (45) days of the time of appointment of the third member of the committee. The decision of the committee shall be binding on both parties. The costs of the professional land appraiser appointed by the subdivider shall be borne entirely by the subdivider. All other costs shall be borne by the Town.

Table 1.5-1 Required Open Space for Subdivisions

(A) Zoning District(s)	(B) Required Percentage of Open Space	(C) Required Percentage of Open Space for Conservation Districts	(D) Maximum Percent in Inaccessible Land*
RA	N/A	30%-50%	N/A
R-20, R-10	8% (0 - 2 units per acre)** 10% (2.1 - 4 units per acre)** 12% (greater than 4 units per acre)**	30%-50%	25%
C-B, G-B	N/A	N/A	N/A
M-1, M-2	N/A	N/A	75%

^{* &}quot;Inaccessible Land" shall include:

- any land where no zoning and/or building construction permits may be issued (such as dedicated easements and rights-of-way (except those existing to only protect underground utilities such as water or sewer lines), wetlands, bodies of water, stormwater detention or retention facilities, etc. as determined by the Administrator); or
- land with a post-development slope greater than 3:1 which severely limits its usefulness as open space.

Note: Floodway areas shall not be included in calculating areas to be considered for Open Space.

^{**} Based on the proposed density of the project subject to the maximum density of the respective zoning district

1.6 LOT DESIGN STANDARDS.

A. PURPOSE OF SITE DESIGN STANDARDS.

This Section establishes standards to guide the design and review of proposed developments involving the layout or development of lots and relationship to streets and other public facilities.

B. MINIMUM LOT STANDARDS.

- 1. The provisions of this § 1.6 shall apply to any newly created or proposed Lot or Parcel resulting from a subdivision of land as provided for in Article 1 of this Ordinance.
- 2. Lots shall meet or exceed zoning district standards and shall be designed for their potential uses, so that adequate buildable area is provided and adequate room for required setbacks and buffer yards will exist on the lot.

C. BLOCKS.

The purpose of this subsection is to discourage long blocks lined with homes and other buildings, which reduces street connectivity and diminishes the efficiency of public and safety services, while increasing distances between residences and non-residential destinations or public gathering places. The maximum and average perimeter of any blocks within a subdivision shall not exceed that as shown in Table 1.6-1 (a dash [–] indicates that the requirement is not applicable). Block lengths shall be measured from intersection to intersection and /or intersection to end point.

Zoning District	Maximum Perimeter (in feet)
R-A	-
R-20, R-10, G- B, C-B	1,800
I-1, I-2	-

Table 1.6-1 Block Size Requirements

D. CORNER LOTS.

Side lot lines of lots abutting a public or private right-of-way shall, to the extent practicable:

- 1. run at right angles to the right-of-way line, or
- 2. in the case of cul-de-sacs or curvilinear street right-of-ways, radial to the curve.

E. LOT FRONTAGE REQUIREMENTS.

1. Unless otherwise permitted herein, every lot resulting from a subdivision of land as provided for in Article 1 of this Ordinance shall abut and have direct access to a publicly maintained street or other public right-of-way legally dedicated, except as provided in this section.

- 2. For proposed subdivisions with frontage on a thoroughfare street, the maximum number of lots to be created shall be limited to five (5) lots. Any proposed subdivision proposing more than five lots shall require the additional lots to be served by a newly constructed internal public street.
- 3. Frontage on a public street shall not be required in the following situations; provided, however, that an easement providing access to the public street shall be recorded and substituted with the application for development approval:
 - a. parcels within nonresidential subdivisions;
 - b. Town home lots where the individual lots are separated from a public right-of-way by a strip of land under common ownership by the owners of the town home lots;
 - c. Lots fronting on approved private streets;
 - d. Lots shall be designed with adequate frontage for the purpose of providing direct physical access to the property from public streets for vehicles and utilities and for public safety equipment.

F. FLAG LOTS.

- 1. Flag lots may be developed on a limited basis in subdivisions where individual development of each lot is contemplated and the Administrator determines that no future street access through the property will be needed. Flag lots may be used to better use irregularly shaped properties or sites with physical limitations, or to eliminate or reduce access to a thoroughfare or collector street. Flag lots shall not be permitted in any proposed Subdivision except as provided for in this section.
- a. The maximum number of flag lots shall be set forth in Table 1.6-2, where the Administrator finds that the flag lot(s): (1) allow for the more efficient use of irregularly shaped parcels of land, or (2) where the integrated nature of multiple buildings on a site dictates the need for such lots.
- 2. The minimum width of the "pole" portion of a flag lot shall be fifteen (15) feet for residential lots and thirty (30) feet for non-residential lots.
- 3. The "pole" portion of the lot shall have maximum length not exceeding 250 feet.

G. CUL-DE-SAC LOTS.

- 1. A lot located on a cul-de-sac that does not maintain the minimum required width along the public street frontage shall provide:
- a. lot frontage of at least 50 percent of the minimum required, but in no case less than 25 feet; and
- b. lot area equal to or greater than the minimum lot area (if one is specified); and
- c. the minimum required lot width at the building line.

H. PERIMETER BUFFER YARD FOR RESIDENTIAL SUBDIVISIONS.

- 1. A buffer yard shall be required along the perimeter of a residential subdivision in order to separate residential lots from:
 - a. abutting thoroughfares; and

- b. abutting non-residential uses.
- 2. The buffer yard for abutting non-residential uses shall be designed and landscaped per the Zoning Ordinance. The buffer yard for abutting a thoroughfare shall be a Type buffer as set forth in the Zoning Ordinance.
- 3. All required buffer yards shall be platted as common areas and may be included as "open space" subject to the standards and criteria as set forth in § 1.5 of this Ordinance.

Table 1.6-2. Maximum Number of Flag Lots

Size of Subdivision	Maximum Number or Percentage (%) of Flag Lots
2 – 20 lots	1 lot
Over 20 lots	1 per every 20 lots

- This table does not apply to the RA District. The RA district does not have a limit on the number of flag lots.
- The Administrator may approve additional flag lots if evidence is presented that physical hardships prevent development of land using conventional lot design.

I. INFRASTRUCTURE STANDARDS.

1. Standards for Street Design.

Public and/or private streets shall be designed in accordance with this Ordinance.

2. Standards for Utilities.

Standards for the design and installation of public utilities shall be in accordance with Appendix C of this Ordinance.

J. (Reserved)

K. ENVIRONMENTAL PROTECTIONS

Any new major residential subdivision shall have lots designed so that:

No lot includes any portion of a stream buffer or the no-build zone required by this or any other local, state of federal regulations.

LEGAL PROVISIONS

Separability

If any portion, clause or sentence of this ordinance shall be determined to be invalid or unconstitutional, such declaration of invalidity shall not affect the remaining portions of this ordinance.

Re-enactment and repeal of existing subdivision ordinance

The provision in part carries forward by re-enactment some of the provisions of the Subdivision Ordinance of the County of Stanly initially adopted and effective January, 1989 up to and including when the Town of Badin Incorporated including any and all subsequent revisions and updates. It is not the intention to repeal, but rather to re-enact and continue in force such existing provisions so that all rights and liabilities that have accrued there under are preserved and may be enforced.

All provisions of the Subdivision Ordinance, which are not re-enacted herein are hereby repealed. All suits at law for inequity and/or all prosecutions resulting from the violation of any subdivision ordinance heretofore in effect, which are now pending in any of the courts of this state or of the United States shall not be abated or abandoned by reason of the adoption of this ordinance, but shall be prosecuted to their finality the same as if this ordinance had not been adopted, and any and all violators of the existing ordinance prosecutions for which have not yet been instituted may be hereafter filed and prosecuted, and nothing in this ordinance shall be construed as to abandon, abate, or dismiss any litigation or prosecution, now pending and/or which may heretofore have been instituted or prosecuted.

Effective date

This ordinance shall take effec	et and be in force from and after:
Date	Mayor, Town of Badin
Date	Town Clerk